
For TATHE 1 Ford OFFICT · Footpatts - Prams & pushbikes so neaessary for Community, Kids & visitors -· lotter, fraffic control 25 Kn zone on Tanyary from sted to playgrand (daw zone)

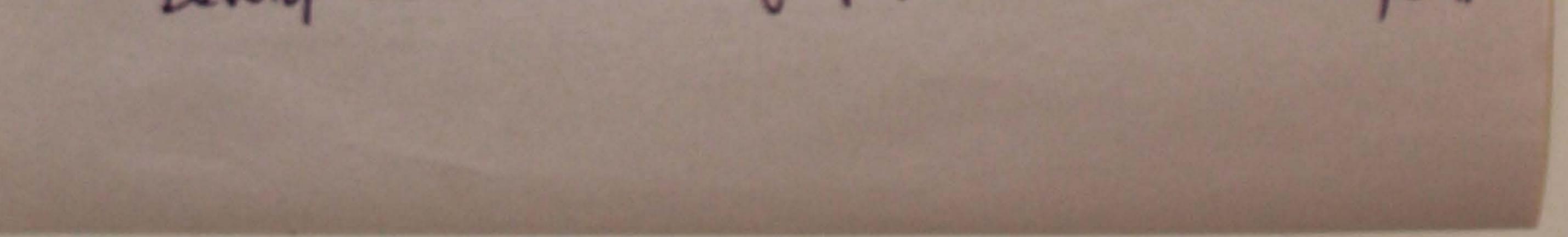
- water to bastess'

- · loadal walk contre (und one), landscaping
- Integrated tarrism a working what precinct
- Stairs at Pennington Bay need to be safe. It is one of most visited locations on KI



Fuel

- More Obvious signage entening town 50km speed limit mony vehicles speed (both tourists & locals)
- " Earlier signoige ne Wharf location nearing Tangara Drive entoring town many vehicles do utum or stop & reverse opposite Relican statue.
 - Water, fivel, facilities for boating visitors, more food options with consistent hours/days/nights. Board walks. Event infrastructure, good roads, a sense of arrival and welcome - signage. "you are here'- major attractions. Welcome - signage. "you are here'- major attractions. Develop The sheed for more groups) food. Notwall swimming Develop The sheed for more groups) food. Notwall swimming



- Wen designer lootpaths, - and scoped fostpaths t spen areas Scating to + other outdoor furnitur Kerbig, Stormaker sarked -) overall beautification of public avers t improvements to entranas of local pusinesses. - footpatt & kub er Longven Rd to Buide Torin along Red bankes Rd. A Supemarket Maybe !!!

A new gatching Vacility + Floating pontoon A Wetlands project for stormwater run off -I like it how its is! -IMPROVE BOAT RAMP! EG PAVE! WASTI POWN FOR MOTORS /TRAICGRS RUBBISH BINS


-Shed -

Support & maintenance at the oval for

Kids & adults to enjoy outdoor activities. Support of "Community sporting" or active encouraging activities, more acceptance for Kids (families). - Water park / feature?

- Employment in Appropriate industry to town - Natural Swimming pool-Kids culture is growing # Kids need water safety skills a suming on closure will help attract younger Remities + held them here Footpaths - along roadside - not wooden structures that need constant attention and money. Leave foreshore from what to CFS shed as it is. No wooden will help attract to CFS shed as it is. No

Wooden Walkways on top of a level bank. (No level banks.) Fix - current path from Redbanks/Scenic Drive corner to Wanderes Rest. No need for alternative along readsidetoo harrow. Small retail outlets on south side of oynthe shed. Clean up this area Develop water area between what & bout laconching. Complete the River Trails route - Indepence Point to Canness.



Expansion of Playground - As per Adelaide natural (wood) equipment. toilets at playground. Even A fooothick aver A WEEK More BBQ - Scating & cared for grounds to enhance opp to enjoy picnics, Kids placy etc.

boat work down arca Goods, meals, entertainet & FUEL move options sur locals re Fuel Outlet VV frod Options + Langer Open HRS. Boating Facilities for visiting vessels - visits now restricted due to lach of alongside temp. berths. Nature-based infrastructure: signage, boardwalks Wharf activation (improve appearance) - seasonal businesses (non-competing) Toilets at: Playground. Do roads, Foorpaths. clean up. WATER - MUST HAVE RETICULATED WATER , School Bus stop near post office (safe) · Repairs on dangerous roads eg Bayview rd. Darely the wheref with some traffic-free precist. Some small retail and many family recreation space Paking behad the township and some traffic freevoads. · Dout agree ned more toilet at playground - develop whourd t Walk / loudscape through to bid hide. Better sign post black walk / loudscape through township sheat & plantings to support.

